Study Area: KIPLING AVE at RATHBURN AVE

City of Toronto Collision Reporting System COLLISION DIRECTORY TABULATION REPORT

Period: 2012/01/01 to 2016/12/31

Toronto

Date Printed: 17-01-27 16:54

Investigator: XXX

Collisions by Year Class of Collision

Ascending

Report Type: Standard Report

Field Sorted: Accident Number

Index:

		Class of Collision					
Year of Collision	Fatal	Personal Injury	Property Damage	Total			
2016	0	0	10	10			
2015	0	2	4	6			
2014	0	1	9	10			
2013	0	1	8	9			
2012	0	3	4	7			
Total	0	7	35	42			

Collision by CRC Unit Class of Collision

CRC Unit of Collision	Fatal	Personal Injury	Property Damage	Total
CrcNorth	0	1	27	28
AccidRptgCen	0	2	2	4
Uncoded	0	2	1	3
D	0	1	2	3
A	0	1	1	2
JA	0	0	1	1 /
CrcWest	0	0	1	1_
Total	0	7	35	42

Road Surface Condition by Class of Collision

		Class of Collision						
Road Surface Condition	Fatal	Personal Injury	Property Damage	Total				
Dry	0	6	26	32				
Wet	0	1	6	7				
Ice	0	0	2	2				
Packed Snow	0	0	1	1				
Uncoded	0	0	0	0				
Spilled liquid	0	0	0	0				
Slush	0	0	0	0				
Other	0	0	0	0				
Mud	0	0	0	0				
Loose Snow	0	0	0	0				
Loose Sand or Gravel	0	0	0	0				
Blank	0	0	0	0				
Total	0	7	35	42				

City of Toronto Collision Reporting System COLLISION DIRECTORY TABULATION REPORT

Period: 2012/01/01 to 2016/12/31

Toronto

Date Printed: 17-01-27 16:54

Investigator: XXX

Initial Impact by Class of Collision

Ascending

KIPLING AVE at RATHBURN AVE

Study Area:

Index:

Report Type: Standard Report

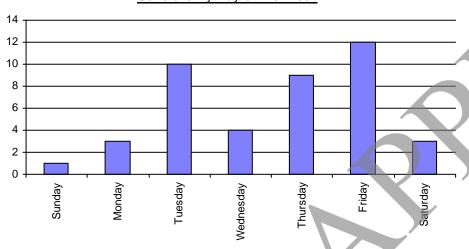
Field Sorted: Accident Number

		Class of Collision						
Initial Impact Type	Fatal	Personal Injury	Property Damage	Total				
Rear End	0	2	16	18				
Angle	0	2	7	9				
Turning Movement	0	0	6	6				
Sideswipe	0	0	4	4				
Other	0	1	1	2				
Pedestrian Collision	0	1	0	1				
Cyclist Collision	0	1	0	1				
Approaching	0	0	1	1				
Uncoded	0	0	0	0				
SMV Unattended Vehicle	0	0	0	0				
SMV Other	0	0	0	0				
Total	0	7	35	42				

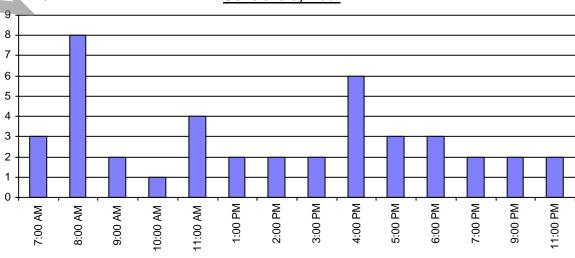
Month of Collision by Class of Collision

		Class of Collision					
Month of Collision	Fatal	Personal Injury	Property Damage	Total			
January	0	0	7	7			
February	0	0	4	4			
March	0	0	3	3			
April	0	0	5	5			
May	0	0	3	3			
June	0	5	0	5			
July	0	0	2	2			
August	0	0	2	2			
September	0	0	2	2			
October	0	0	3	3			
November	0	1	1	2			
December	0	1	3	4			
Total	0	7	35	42			

Collisions By Day of The Week



Collisions by Hour



Disclaimer

Study Area: KIPLING AVE at RATHBURN AVE Report Type: Standard Report City of Toronto COLLISION DIRECT

City of Toronto Collision Reporting System COLLISION DIRECTORY TABULATION REPORT

Period: 2012/01/01 to 2016/12/31

Toronto

Date Printed: 17-01-27 16:54

Investigator: XXX

Initial Impact by Initial Direction of Driver

Field Sorted: Accident Number

Ascending

Index:

		Initial	Direction of I	Driver		
Initial Impact Type	Northbound	Southbound	Eastbound	Westbound	None Given	Total
Rear End	9	7	9	6	2	33
Angle	5	4	5	1	1	16
Turning Movement	4	3	5	1	0	13
Sideswipe	3	6	0	0	0	9
Other	1	1	0	1	0	3
Approaching	1	1	0	0	0	2
Pedestrian Collision	0	0	1	0	0	1
Cyclist Collision	0	1	0	0	0	1
SMV Unattended Vehicle	0	0	0	0	0	0_
SMV Other	0	0	0	0	0	0
Blank	0	0	0	0	0	0
Total	23	23	20	9	3	78

Traffic Control Device by Class of Collision

		Class of Collision				
Traffic Control Device	Fatal	Personal Injury	Property Damage	Total		
Traffic Signal	0	7	21	28		
No Control	0	0	13	13		
Stop Sign	0	0	1	1		
Yield Sign	0	0	0	0		
Uncoded	0	0	0	0		
Traffic Gate	0	0	0	0		
Traffic Controller	0	0	0	0		
Streetcar (Stop for)	0	0	0	0		
School Guard	0	0	0	0		
School Bus	0	0	0	0		
PXO - No Ped	0	0	0	0		
Police Control	0	0	0	0		
Pedestrian Crossover	0	0	0	0		
Blank	0	0	0	0		
Total	0	7	35	42		

Study Area: KIPLING AVE at RATHBURN AVE

Report Type: Standard Report Field Sorted: Accident Number

Index: Ascending

City of Toronto Collision Reporting System COLLISION DIRECTORY TABULATION REPORT

Period: 2012/01/01 to 2016/12/31

Toronto

Date Printed: 17-01-27 16:54

Investigator: XXX

Category of Person By Severity of Injury

			ity of In			
Category of Person	None	Minimal	Minor	Major	Fatal	Total
Animal	0	0	0	0	0	0
Blank; N/A	0	0	0	0	0	0
Company	0	0	0	0	0	0
Cyclist	0	1	0	0	0	1
Cyclist - Not Hit	0	0	0	0	0	0
Cyclist Passenger	0	0	0	0	0	0
Driver	74	1	2	0	0	77
Driver - Not Hit	1	0	0	0	0	1
In-Line Skater	0	0	0	0	0	0
Moped Driver	0	0	0	0	0	0
Moped Passenger	0	0	0	0	0	0
Motorcycle Driver	0	0	0	0	0	0
Motorcycle Passenger	0	0	0	0	0	0
Other	0	0	0	0	0	0
Other Property Owner	0	0	0	0	0	0
Passenger	18	0	4	0	0	22
Pedestrian	0	1	0	0	0	1
Pedestrian - Not Hit	0	0	0	0	0	0
Runaway - No Driver	0	0	0	0	0	0
Trailer Owner	0	0	0	0	0	0
Truck Driver	1	0	0	0	0	1
Unknown - FTR	0	0	0	0	0	0
Vehicle Owner	2	0	0	0	0	2
Victim	0	0	0	0	0	0
Wheelchair	0	0	0	0	0	0
Witness	0	0	0	0	0	0
Total	96	3	6	0	0	105

Category of Person Involved By Age Group

					Age Gr						
Catagory of Person	0 - 4 y	rs 5-14 yr	s 15-19 yrs	20-24	yrs 25-34 yr:	s 35-44 yr	s 45-54 yr	s 55-64 y	/rs 65+	No Age	Tota
Driver	0	0	1	2	15	10	16	14	16	3	77
Passenger	2	3	0	1	3	0	0	1	1	11	22
Other	0	0	0	0	0	1	0	0	0	4	5
Truck Driver	0	0	0	0	1	0	0	0	0	0	1
Pedestrian	0	0	1	0	0	0	0	0	0	0	1
Driver - Not Hit	0	0	0	0	0	0	0	0	0	1	1
Cyclist	0	0	0	1	0	0	0	0	0	0	1
Pedestrian - Not Hit	0	0	0	0	0	0	0	0	0	0	0
Motorcycle Driver	0	0	0	0	0	0	0	0	0	0	0
Moped Driver	0	0	0	0	0	0	0	0	0	0	0
Cyclist - Not Hit	0	0	0	0	0	0	0	0	0	0	0
Total	2	3	2	4	19	11	16	15	17	19	108

Study Area: KIPLING AVE at RATHBURN AVE

Report Type: Standard Report

Field Sorted: Accident Number

Ascending

Index:

City of Toronto Collision Reporting System COLLISION DIRECTORY TABULATION REPORT

Period: 2012/01/01 to 2016/12/31

Toronto

Date Printed: 17-01-27 16:54

Investigator: XXX

Manoeuver by Initial Direction of Driver

anoeuver by initial birectio	11 01 011101					
		Initial	Direction of I	Driver		
Manoeuver	Northbound	Southbound	Eastbound	Westbound	None Given	Total
Going Ahead	9	15	10	3	1	38
Stopped	4	4	5	5	0	18
Turning Left	6	0	4	0	0	10
Slowing or Stopping	3	1	1	1	0	6
Changing Lanes	0	2	0	0	0	2
Unknown	0	0	0	0	2	2
Overtaking	0	1	0	0	0	1
Reversing	1	0	0	0	0	1
Disabled	0	0	0	0	0	0
Making "U" Turn	0	0	0	0	0	0
Merging	0	0	0	0	0	.0
Other	0	0	0	0	0	0
Blank	0	0	0	0	0	0
Pulling Away from Shoulder or	0	0	0	0	0	0
Pulling Onto Shoulder or towar	0	0	0	0	0	0
Stopped or Parked	0	0	0	0	0	0
Turning Right	0	0	0	0	0	0
Parked	0	0	0	0	0	0
Total	23	23	20	9	3	78

Top 10 Charges Laid by Class of Collision

	Class of Collision					
Charge	Fatal	Personal Injury	Property Damage	Total		
Turn or Change Lane Not In Safety	0	0	4	4		
Red Light - Fail to Stop	o	1	1	2		
Drive M/V - No Licence	0	1	1	2		
Fail to Surrender Permit for M/V	0	1	0	1		
Fail to Surr. Suspended Lic. Minist	0	0	1	1		
Careless Driving HTA 111	0	1	0	1		
Total	0	4	7	11		

City of Toronto Collision Reporting System COLLISION DIRECTORY TABULATION REPORT

Period: 2012/01/01 to 2016/12/31

Toronto

Date Printed: 17-01-27 16:54

Investigator: XXX

Apparent Driver Condition by Class of Collision

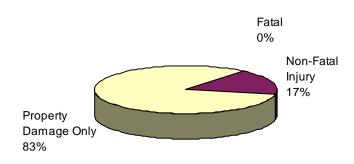
KIPLING AVE at RATHBURN AVE

	Class of Collision					
Driver Condition	Fatal	Personal Injury	Property Damage	Total		
Normal	0	11	48	59		
Uncoded	0	0	14	14		
Unknown	0	1	1	2		
Inattentive	0	0	2	2		
Medical or Physical Disability	0	1	0	11		
Other	0	0	0	0		
Had Been Drinking	0	0	0	0		
Fatigue	0	0	0	0		
Blank	0	0	0	0		
Ability Impaired, Drugs	0	0	0	0		
Ability Impaired, Alcohol Over .80	0	0	0	0		
Ability Impaired, Alcohol	0	0	0	0		
Total	0	13	65	78		

Apparent Driver Action by Class of Collision

	Class of Collision			
Driver Action	Fatal	Personal Injury	Property Damage	Total
Driving Properly	0	8	29	37
Uncoded	0	0	12	12
Following too Close	0	1	7	8
Other	0	0	5	5
Failed to Yield Right of Way	0	0	5	5
Disobeyed Traffic Control	0	2	2	4
Improper Turn	0	1	2	3
Lost control	0	1	1	2
Speed too Fast For Condition	0	0	1	1
Improper Lane Change	0	0	1	1
Wrong Way on One Way Road	0	0	0	0
Speed too Slow	0	0	0	0
Improper Passing	0	0	0	0
Exceeding Speed Limit	0	0	0	0
Blank	0	0	0	0
Total	0	13	65	78

Collisions By Classification



Study Area:

Index:

Report Type: Standard Report

Field Sorted: Accident Number

Ascending